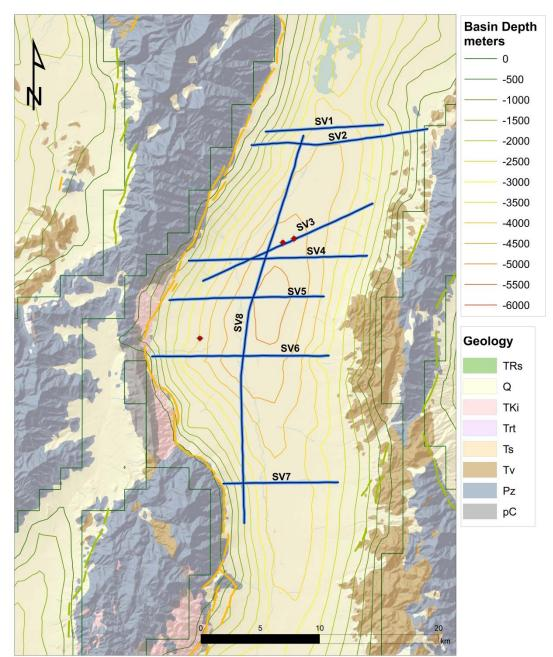
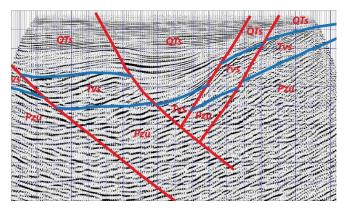
APPENDIX B



INTERPRETED SEISMIC REFLECTION PROFILES, STEPTOE VALLEY, NEVADA

Figure B-1. Generalized geologic map of the Steptoe Valley area, showing locations of interpreted seismic reflection profiles, Quaternary faults (red, yellow, and green lines), and depth of Neogene basin-fill sediments. Interpreted profiles are shown by bold blue lines. Red dots are wells with available data from logs, cuttings, or core.

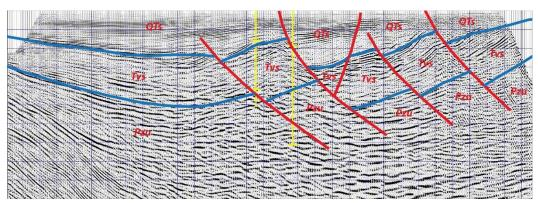
Profile SV1



Seismic data owned or controlled by Seismic Exchange, Inc.; interpretation is that of the University of Nevada, Reno.

Seismic data owned or controlled by Seismic Exchange, Inc.; interpretation is that of the University of Nevada, Reno.

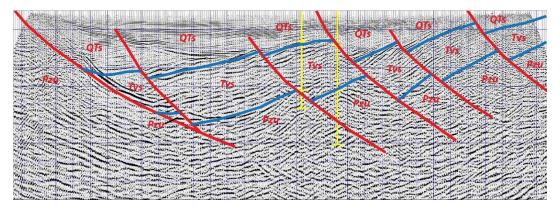
Profile SV3




Seismic data owned or controlled by Seismic Exchange, Inc.; interpretation is that of the University of Nevada, Reno.

Profile SV2

Profile SV4




Seismic data owned or controlled by Seismic Exchange, Inc.; interpretation is that of the University of Nevada, Reno.



Profile SV5

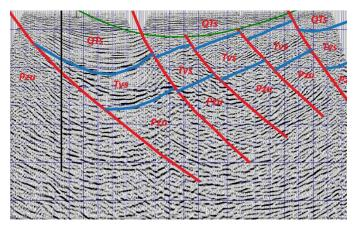
Seismic data owned or controlled by Seismic Exchange, Inc.; interpretation is that of the University of Nevada, Reno.

Profile SV6




Seismic data owned or controlled by Seismic Exchange, Inc.; interpretation is that of the University of Nevada, Reno.

Profile SV7



Seismic data owned or controlled by Seismic Exchange, Inc.; interpretation is that of the University of Nevada, Reno.

Profile SV8



Seismic data owned or controlled by Seismic Exchange, Inc.; interpretation is that of the University of Nevada, Reno.